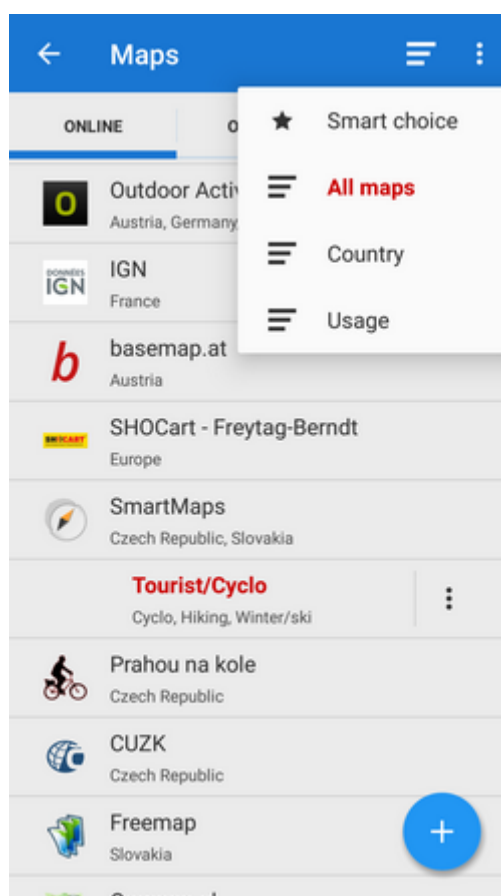










Map Manager



The Map Manager is Locus Map's main communication screen where you can select your map to **display** and **download** for offline use. It is launched by  icon in the main menu or in the right corner of the top panel. The Maps Manager screen includes a top bar with  *sort by* button and  *action menu* button and a window divided into three tabs:

Online

A list of all available online maps that can be displayed in **Locus Map**. By default it is sorted by map

providers but you can easily change the sorting by the *Sort by* button menu - by  **Country**, by  **Usage** and by  **Smart choice** (last used maps and most often used maps). To get the map you require, tap the group to unfold and select. As is mentioned in the [Main Screen](#) chapter, **Locus Map** selects the entry map automatically after the first run of your app. The selected map is online and is backlighted **orange** in the Manager. To change the displayed map, tap the selected one and confirm terms of its use. More about [Online maps >>](#)

Offline


This tab contains all maps that do not require internet connection to be displayed. These can be obtained from several sources:

- by [downloading](#) online maps directly in the app. Not all online maps in Locus Map can be downloaded, as it is mentioned in the [Online Maps](#) chapter.
- from **external sources** - websites, map e-shops, PC software etc. How to add external maps into Locus Map is referred to in more detail in [External Maps >>](#)
- from [Locus Store](#). Locus Store offer contains a lot of offline maps from many providers and also [LoMaps >>](#) - a portfolio of maps rendered **directly by Locus Map** application from [OpenStreetMap](#) data via the [MapsForge](#) toolbox. Three Locus Map can be downloaded for free, others for a symbolic fee. The maps can be rendered in several themes among which it is possible to switch: hiking, biking, ski, town plan and road map.

WMS

A list of installed WMS sources - WMS (Web Map Service) is a standard protocol for serving georeferenced map images over the **Internet** that are generated by map servers using data from a GIS database. **Locus Map** offers a variety of **Worldwide sources** that can be displayed in an overlay above your active map or a direct URL entry to activate any WMS source you wish.

`<html>
</html>`Usage of WMS maps is limited in Locus Map Free to 250 map tiles per one Locus session.`<html>
</html>` More about [WMS in Locus Map >>](#) You can select which of map **tabs to display** in the Manager. It helps to keep the manager **clear** provided you do not use all of Locus

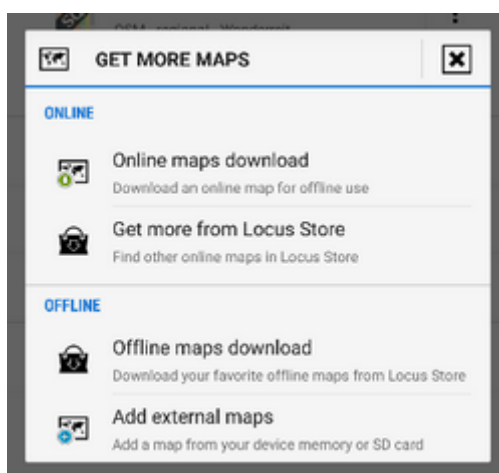
Map's available sorts of maps. Tap the  *Action button* in the upper right corner, select **Visible tabs** and tick the desired ones. For further settings, tap the [Settings](#) option.



Adding Maps

Distinctive blue button in the lower right corner launches a dialog for adding maps. There are four ways how to obtain more maps in two categories:

Online



- **Online maps download** - downloads an online map for offline use
- **Get more from Locus Store** - switches Locus Store on to display more available online maps

Offline

- **Offline maps download** - switches appropriate part of Locus Store on to select offline map to download or purchase
- **Add external maps** - adds a map obtained from an external source that is stored in the device internal memory or SD card

Quick Map Switch



A very useful feature of Maps Manager if you work with **various types of maps at once**. It offers your **last** used online maps, **nearest** offline maps to your position at one tap. It can be added on your screen as another button by selecting **Menu > Settings > Map control&panels > Quick Map Switch**. There you define when to display it - never, when out of map or always. More about it in [Maps Settings >>](#)

Last
update: manual:user_guide:maps_mmanager https://docs.locusmap.eu/doku.php?id=manual:user_guide:maps_mmanager&rev=1441806365
2015/09/09 15:46

From:
<https://docs.locusmap.eu/> - **Locus Map Classic - knowledge base**

Permanent link:
https://docs.locusmap.eu/doku.php?id=manual:user_guide:maps_mmanager&rev=1441806365

Last update: **2015/09/09 15:46**

